

2022/23

Hampshire Premier Football League

coatstu5 [Company name] 2022/23

<u>Symbols</u>





Local bus



Walking

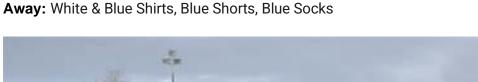


Page 2Senior DivisionPage 18Division One

Senior Division

Andover New Street Swifts

Ground: Foxcotte Park, Foxcotte Lane, Charlton, SP11 0TA **Telephone**: 07769 697421 **Home:** Green & Black Striped Shirts, Black Shorts and Socks





Driving to the Ground



Leave A303 at the Weyhill Junction (A342) and after crossing A303, take second exit at large roundabout across the face of the Premier Hotel towards Ludgershall. Around. ¹/₂ mile turn right into Short Lane (marked Pentons) and continue into Harroway Lane and to the T junction, turn right in to Foxcotte Lane and after ³/₄ mile turn left - which is still Foxcotte, at the next roundabout go straight across into the ground.



Train to **Andover Railway Station** then walk up to the end of the Station Walk then do a right and then left into Charlton Road walk up to the roundabout and walk straight on, at outside Constable Court take the **Stagecoach South 3 bus** to Brancaster Road, walk up to the end of the road and take a left and the ground is 700 yards on the left.

Clanfield

Ground - Westleigh Park, Martin Road Havant PO9 5TH **Telephone**: 07900 580510 **Home:** Blue and Black Striped Shirts, Black Shorts & Socks **Away:** Yellow shirts, Blue shorts, Yellow socks



Driving to the Ground



Take the M6 to just after Junction 5 and merge on to the M42 At junction 3A, exit onto M40 toward London/ Warwick/ Stratford then at junction 9, take the A41/A34 exit to Bicester/ Aylesbury/ Oxford/ Newbury.

At the roundabout, take the 3rd exit onto A34 then just before Winchester At the roundabout, take the 3rd exit onto the M3 ramp to Southampton/ Bournemouth/ Portsmouth and merge on to the M3 then just before Southampton keep to the left hand side and take the M27 after 20 mile just after Portsmouth take the exit for the A27, then take a right after a mile on to the B2149/A3023 exit toward Havant/ Hayling Island into Havant.

At the Hayling Island roundabout, follow the road through the town centre crossing three sets of traffic lights until you go over the railway and come to a roundabout. Go straight on, through another three sets of lights. At the fourth, just past the Elf garage, turn right into Bartons Road.

The ground will be on your right. At the top of the hill immediately after a pedestrian crossing, turn right into Martin Road. The entrance to the ground is several hundred yards along the road on your right.

From North East

From the M25 take junction 10 on to the A3, follow the A3 southwards until it becomes the A3. Just after it does take the B2149 turning, signposted to Emsworth, at the top of the slip road turn left, follow the road to a small roundabout and turn right. Continue along this road into Rowlands Castle and you'll be confronted by a small double roundabout.

Go straight over the first and right at the second, taking the road running down the righthand side of the Shell petrol station. Follow this road round until it becomes a dual carriageway. At the first set of traffic lights turn left into Bartons Road. The ground will be on your right. At the top of the hill immediately after a pedestrian crossing, turn right into Martin Road. The entrance to the ground is several hundred yards along the road on your right.

Public Transport





Train to **Havant Railway Station**, leave the station by the north exit (that being the side that doesn't have the main ticket office), walk north up Leigh Road, directly ahead of you on leaving the station. After half a mile the road eventually comes to a dead end by a junction onto a dual carriageway, cross the road and walk along the right-hand side of the dual carriageway (this is pavement, the route runs along a housing estate), continue up to the next set of traffic lights, just before a petrol station and opposite the Heron pub, and looking right you should see a dead-end road and the ground's floodlights. Turn into the road and the ground entrance is a hundred yards on the left.

Colden Common

Ground - Oakwood Park, Oakwood Avenue, Otterbourne, SO21 2ED Telephone: 07506 459508 Home: Red & White Stripes, Red Shorts and Socks Away: Yellow and Black Shirts, Black Shorts, Yellow Socks

Driving to the Ground



From Junction 12 (Eastleigh North) of the M3, follow signs into Otterbourne, just past the Esso Garage turn right into Oakwood Avenue, the ground is at the end of the road behind the houses.



Public Transport







3 minutes

Train to **Southampton Central Railway Station** then out at the main entrance and walk down the Western Esplanade and then turn left and cross the road and walk through Watts park to the Cenotaph and take the **Bluestar 1 bus** to Oakwood Avenue and it's a three minutes' walk to the ground



Ground: Front Lawn (3G), Hampshire FA, Somborne Drive, Havant, PO9 5AN **Telephone**: 07947 796157 **Home:** Royal Blue Shirts, White Shorts, Royal Blue Socks **Away:** Yellow Shirts, White Shorts, White Socks





From A3M come off at exits for Leigh Park. From the South turn right onto Purbrook Way, straight over the next 4 roundabouts and Leigh Park shopping centre is on your lefthand side. At the mini-roundabout, turn left into Somborne Drive and after passing the shops turn right towards Front Lawn venue.

From the North exit from A3(M) come off signposted Waterlooville, take the first exit onto Hulbert Road and follow this until you reach Purbrook Way Roundabout (Asda) turn left onto Purbrook Way, and then as from the south.



Train to **Havant Railway Station** then walk over to the bus station and from Stop C take the **Stagecoach South 39 bus** to Park Parade then take a right in to Bishopstoke Road and go straight on at the end and the ground is on the left.



Ground: Front Lawn (3G), Hampshire FA, Somborne Drive, Havant, PO9 5AN **Telephone**: 07920 776435 **Home:** Yellow Shirts, Yellow Shorts, Black Socks **Away:** Pink & Black Shirts, Black Shorts, Pink Socks





From A3M come off at exits for Leigh Park. From the South turn right onto Purbrook Way, straight over the next 4 roundabouts and Leigh Park shopping centre is on your lefthand side. At the mini-roundabout, turn left into Somborne Drive and after passing the shops turn right towards Front Lawn venue.

From the North exit from A3(M) come off signposted Waterlooville, take the first exit onto Hulbert Road and follow this until you reach Purbrook Way Roundabout (Asda) turn left onto Purbrook Way, and then as from the south.



Stagecoach South 39 bus to Park Parade then take a right in to Bishopstoke Road and go straight on at the end and the ground is on the left.

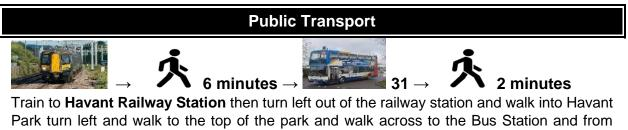
Hayling United

Ground: The Hayling College, Church Road, Hayling Island, PO11 0NU Telephone: 07584 196719 Home: Black & White Shirts, Black Shorts & Socks Away: All Blue





From the A27 dual carriageway, east of Portsmouth take the slip road signed for Hayling Island. Follow signs for Hayling Island (A3023), after crossing the bridge onto the island follow Havant Road to mini roundabout junction take the first exit with Church Road, with the college 450m on the left.



Park turn left and walk to the top of the park and walk across to the Bus Station and from Stance C take the **Stagecoach South 31 bus** to Hayling College and the ground is at the back of the college.



Ground: King George V Playing Fields, London Road, Hook, RG27 9JJ **Telephone**: 07825 442224 **Home:** Blue Shirts, Navy Shorts, Navy Socks **Away:** Yellow Shirts, Black Shorts, Black Socks



Driving to the Ground



From M3 Junction 5 and from the south take the first exit and from the north take the third exit and the roundabout onto the A287 Hook Common and the ground is on the right which they share with the cricket club.

Public Transport \rightarrow \checkmark 14 minutes

Train to **Hook Railway Station** and then walk up the station approach and turn right and walk up to the Station road roundabout and turn left and walk down to the Hogget pub and turn left into Hook Common and the ground entrance is on the left after 100 yards and then the ground is 100 yards up the lane which they share with the cricket club.

Infinity

Ground: Memorial Recreation Ground, Selsey Road, Sidlesham, PO20 7RD **Telephone**: 07833 452904 **Home:** Yellow Shirts, Black Shorts, Black Socks **Away:** White & Blue Shirts, Blue Shorts, Blue Socks



Driving to the Ground



Take the A27 and then Fishbourne roundabout take the third exit for the Chichester bypass, take the third exit at the Stockbridge roundabout onto the A286, then at the mini roundabout take the first exit onto the B2201, then at the T Junction take a right onto the B2145 into Sidlesham, the ground is on the right just along the road signposted 'Sidlesham Memorial Recreation Ground', along drive way and into car park.



Train to **Chichester Railway Station** then walk out and cross the road to the bus station and take the **Stagecoach South 51 bus** to May Close on Selsey Road cross the road turn right then first left and walk up to the ground which is on the right.

Liphook United

Ground - Liphook Recreation Ground London Road Liphook GU30 7AN **Telephone**: 07407 098547 **Home:** All Royal Blue **Away:** Yellow Shirts, Blue Shorts and Socks



Driving to the Ground



From A3 take the Liphook exit onto London Road (B2171) the ground is on the left just before the town centre and then take the next lane after the Methodist church on the left.

Public Transport



14 minutes

Train to **Liphook Railway Station** then go out the main entrance and go up to Station Road there turn left and then first left into Midhurst Road go to the first roundabout and go left and at the next roundabout go left keeping on Midhurst Road and at the end and at the mini roundabout go left then the next mini roundabout go right and at the next mini roundabout take a right past the Green Dragon and then take the next lane after the Methodist church on the right.

Liss Athletic

Ground - Newman Collard Playing Fields Hill Brow Road Liss GU33 7LH **Telephone**: 07764 271446 **Home:** Royal Blue Shirts, Navy Shorts & Socks **Away:** All Green



Driving to the Ground

Take the A3 North and South to Ham Barn roundabout, turn right from the North and left form the South into Andlers Ash Road, after one mile turn right at the T Junction and then first left for Newman College with the ground 250 yards on your left.

Public Transport



Take the train to **Liss Railway Station** and its seventeen minutes' walk to the ground by walking up Station Lane then turn right onto Station Road and first right into Hill Brow Road and the entrance to the ground is 500 yards on the left then walk up past the tennis courts and the ground is on the left.



Locks Heath

Ground - Locks Heath Recreation Ground Warsash Road Titchfield Common PO14 4JX **Telephone**: 07732 663053 **Home:** Red & Black Shirts, Black Shorts, Red Socks **Away:** Yellow Shirts, Blue Shorts, Yellow Socks





Leave the M27 at Junction 9 and follow the A27 towards Fareham, go past the Eaton factory on your left and at the next roundabout take the fourth exit into Warsash Road, leave next roundabout at first exit continuing on Warsash Road, at the next roundabout, leave at first exit and the ground is situated around 800 yards on the right.



Train to **Fareham Railway Station** and outside the main entrance go to Stop O and get the **First in Hampshire X4 Solent Ranger bus** for Southampton and get off at the ground then walk across the cricket ground to the pitch.

Paulsgrove

Ground - Marsden Road Paulsgrove Portsmouth PO6 4JB Telephone: 07730 497109 Home: All Navy Blue Away: All Yellow



Driving to the Ground



Leave the M27 Junction 12 by the Marriott Hotel, join the M275, following the signs for the A3 to Paulsgrove and Cosham, going straight on at the first set of lights, at the next set of traffic lights turn left into Allaway Avenue. Continue on this road for arround one mile and you will come to a row of shops on your left, at the Kwick Mark turn left into Marsden Road (Signposted for Pualsgrove Community Centre) and the ground is situated at the bottom on your right just before the railway bridge.



Train to **Cosham Railway Station** then go out onto the Portsmouth Road and then take a right into Cosham Interchange at the end cross the road turn left go over to King George V Playing Fields stop F and take the **First Solent 3 bus** to the shops in Allenway Avenue then walk back and take the first right into Marsden Road the entrance to the ground is the top of the road on the right before the bridge.

Sway

Ground: Jubilee Field, Station Road, Sway, SO41 6BE Telephone: 07793 420134 Home: All Red Away: All Blue

Driving to the Ground



From Junction 1 of the M27 then take the first exit at the roundabout from the east or third from the west onto the A3, at the roundabout take the third exit onto the A337 into the centre of Lyndhurst, follow the one-way system taking the A337down Gosport Lane towards Brockenhurst, on entering Brockenhurst, turn right onto the B3055 opposite the Careys Manor Hotel. Go straight across the staggered cross roads in the centre of Brockenhurst i.e. left and quick right into Sway Road.

Follow this road to the T-junction where you turn right for Sway B3055, continue past the Hare and Hounds pub and continue through bends for half a mile before turning right past the football ground into Station Road (signed Village Centre & railway station). The ground entrance is on the right with a small car park



Public Transport





8 minutes

Train to **Sway Railway Station** and walk to the top of the Station Approach and turn right into Station Road with ground on the left after 8 mins.

Whitehill & Bourdon

Ground: Bordon & Oakhanger Sports Club (BOSC), Bolley Avenue, Bordon, GU35 9HG
Telephone: 07427 688912
Home: Red & Navy Shirts, Navy Shorts and Socks
Away: Sky Blue Shirts, Navy Shorts, Sky Blue Socks

Driving to the Ground



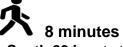
From A3(M) take the A325 exit towards Farnham & Bordon, merge onto Longmoor Road. At roundabout take the first exit onto Petersfield Road (A325), at the next roundabout take second exit onto Templars Way, turn left onto Oakhanger Road, first right after the lights onto Bolley Avenue, ground on the right.



Public Transport







Train to **Hazelmere Railway Station** and then take the **Stagecoach South 23 bus** to the Shed pub on Buds lane in Bordon and walk up to the top of Buds Lane turn left into Oakhanger Road and go straight on at the lights then first right into Bolley Lane and the ground is 100 yards on the right.

Winchester Castle

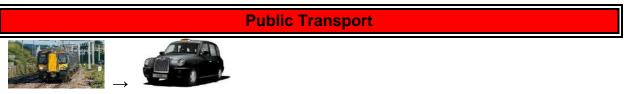
Ground - Hampshire C.C. Sports Ground Petersfield Road Chilcomb Winchester SO21 1HU Telephone: 07493 212751 Home: Red and Black Striped Shirts, Black Shorts & Socks Away: All Yellow





Leave to M3 at Junction 10 at the roundabout take the third exit onto the A31 and straight on at the next roundabout the A31 runs parallel with the Motorway for one mile. At the spitfire roundabout take the third exit still signed Alton / Alresford / Petersfield (A31 / A272). After 50 yards use centre of road space to turn right up track to the top of the hill where the ground is situated.

From the north take the M3 to junction 9 and at the roundabout take the first exit onto the A272 this runs parallel with the M3 and at the next roundabout called the Spitfire Roundabout take the first exit, after 50 yards use centre of road space to turn right up track to the top of the hill where the ground is situated.



Train to Winchester Railway Station then taxi to the ground.

Plus: Moneyfields Reserves.

Division One

AFC Netley

Ground: Netley Recreation Ground, Castle Road, Netley, Southampton, SO31 5HW Telephone: 07549 797977 Home: All Blue Away: All Red



Driving to the Ground



Take the M27 to Junction 8 from the North take the third exit and from the south east take the first exit at the roundabout, at the next roundabout take the second exit into Hamble Lane A3025, go straight on at the next two roundabouts, then take a right for Portsmouth A3025, then take a left for Sunnydale Farm camping sight, then take the first left after Woodies Wine bar into St Edwards Road, at the T Junction turn right into Priory Road, then second left into Castle Road and park in Robin Place on the right and walk through to the ground.



Train to Netley Railway Station and then take a left into Station Road, walk down to the Catholic Church and take a right walk down through between the houses there is a path on the right and then take a right into Queens view and at the top take a right into Robins Place for the ground

AFC Petersfield

Ground: West Meon Sports Ground, Headon View, West Meon, GU32 1LH Telephone: 07958 194064 Home: Blue & Yellow Shirts, Blue Shorts and Blue Socks Away: All Green & White



Driving to the Ground



Take the A3 and leave for Winchester and Alton and at the roundabout take the fourth exit onto the A272 and at the West Meons kebab van take a left onto the A32 and at the T Junction turn left to stay on the A32 at the petrol station, then taking a right at the signpost 'Recreation Ground and Sports Club' on to West Meon Village Hall, which becomes Headon View, follow around to the right and car park at end which they share with the cricket club.

From A32 heading North, continue through West Meon, taking the signpost 'Recreation Ground and Sports Club' on to West Meon Village Hall, which becomes Headon View, follow around to the right and car park at end.

Public Transport Image: Second state of the second state of

Take the train to **Winchester Railway Station** then walk up Station Road and take a slight right into City Road and across from the Funeral Directors at stop SB take the **Stagecoach South 64 bus** to Headon View taking the signpost 'Recreation Ground and Sports Club' on to West Meon Village Hall, which becomes Headon View, follow around to the right and car park at end.

Broughton

Ground: Broughton Sports Field, Buckholt Road, off Salisbury Road, Broughton, SO20 8BU **Telephone**: 07584 209226 **Home:** Blue Shirts, Navy Shorts, Navy Socks

Away: Orange Shirts, Black Shorts, Black Socks



Driving to the Ground



Take the A343 Over Wallop lower crossroads and there turn left onto Old Salisbury Road (B3084) and stay on B3084 until you reach Broughton. Buckholt Road is the first on the left as you enter the village and the entrance to the ground is 100 yards on the right.

Public Transport



Take the train to **Winchester Railway Station** then walk up Station Road and take a left and walk up cross the road and at the bus stop across from Azets take the **Stagecoach in the South 7 bus** this becomes the **16 bus** for Houghton so stay on the bus, take it to the Greyhound pub walk back turn right and at the end turn right and first left for Buckholt Road and the entrance to the ground is 100 yards on the right.

Headley United

Ground - Headley Playing Fields Mill Lane Headley GU35 0PD Telephone: 07748 901381 Home: Yellow Shirts, Black Shorts and Yellow Socks Away: White Shirts, Blue Shorts and Socks



Driving to the Ground



From A3 heading North and South take slip road onto A325 toward Farnham & Bordon. Take first exit on roundabout from the south second from the north and follow A325 at the Whitehills roundabout take first exit then straight on at the next and continue to Bourdon roundabout then take the second exit to the traffic lights on the crossroads with the B3002 (adjacent to old Fire Station). Turn left at the lights onto Lindford Road, then take a left toward Headley & Grayshott, continue onto to Headley Playing Fields on the right opposite Churchfields Estate.

Public Transport Public Transport \checkmark <th

Train to **Halesmere Railway Station** and opposite the station take the **Stagecoach South 23 bus** and alight at Church Fields on Mill Lane and after 20 yards take a left down the lane to the ground which is on the right.

Hedge End Town

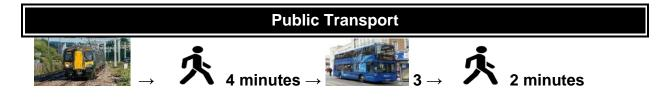
Ground - Norman Rodaway Sports Ground Heathhouse Lane Hedge End SO30 0LE Telephone: 07766 007320 Home: Black & White Striped Shirts, Black Shorts, Black & White Socks Away: Red Shirts, Black Shorts, Black & White Socks



Driving to the Ground



From M27 (Westbound), take Junction 8 turning (Southampton/ Hamble), then first exit from the North or third exit from the south/East onto Dodwell Lane, take second exit at roundabout to Barnfield Way, where road merges with Heath House Lane. Ground car park is on the righthand side just before the roundabout.



Train to **Eastleigh Railway Station** then take the **Bluestar 3 bus** going for Southampton and take it to Kings Copse Lane the ground is a two minutes' walk and the entrance to the ground is on the right after the roundabout



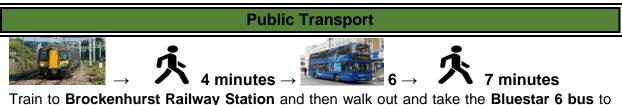
Ground: Coles Mead Recreation Ground, Wellands Road, Lyndhurst, SO43 7AD
Telephone: 07539 338789
Home: Green & Black Striped Shirts, Black Shorts, Green Socks
Away: Yellow & Blue Shirts, Blue Shorts and Socks



Driving to the Ground



From Junction 1 of the M27 at the roundabout take the third exit from the south and first exit at the Barlaycorn roundabout and then third exit at the next roundabout onto the A337 follow the signs for Lyndhurst. On entering the village (shortly after passing the Gulf garage on the left) turn left into Wellands Road just before the lights at the Fayres mead building and Coles Mead football ground is at the top of the road between the houses.



Train to **Brockenhurst Railway Station** and then walk out and take the **Bluestar 6 bus** to the Crown Hotel on High Street and then take a left and then first right into Wellands Road, Coles Mead football ground is at the top of the road between the houses.

Meon Milton

Ground: Cockleshell Community Sports Ground, Cockleshell Gardens, Eastney, PO4 9SA **Telephone**: 07712 626817 **Home:** Yellow Shirts, Blue Shorts and Socks **Away:** Red Shirts, Black Shorts and Socks



Driving to the Ground



Take the M3/A3 from the North and from east and west take the M27 to Havant and join the A27 then take the signpost for Portsmouth and Southsea and at the roundabout take second exit onto A2030 Eastern Road, turn left onto Milton Road A288for the United Reform Church, after about a mile turn left onto Bransbury Road at the Cumberland Arms, right into Henderson Road, then left into Cockleshell Gardens and follow the road right for the ground.



Train to **Fratton Railway Station** then walk down and cross the footbridge to Talbot and walk up to the bus stop and take the **Bluestar 1 bus** to Bransbury Park walk down turn left onto Bransbury Road at the Cumberland Arms, right into Henderson Road, then left into Cockleshell Gardens and follow the road right for the ground.

Michelmersh & Timsbery

Ground: Timsbury Recreation Ground, Mannyngham Way, Timsbury, SO51 0NJ **Telephone**: 07590 820402 **Home:** Amber & Black Shirts, Black Shorts and Socks **Away:** Red Shirts, Black Shorts and Socks



Driving to the Ground



Leave the A303 and join the A30 and at the Bullingdon Cross Roundabout take the first exit to keep on the A30, and then take first left and follow the A30 to just past Stockbridge, and then take the first exit onto the A3057, then take a right for Romsey, on reaching Timsbury and passing Hunts Farm Sports Ground on the right, turn right into New Road then right again into Mannyngham Way with the ground is on the right which they share with the local cricket club.



45 minutes

Train to **Mottisfont and Dunbridge Railway Station** then walk down the Mill Arms and turn right and walk down Barley Hill walk down to Kimbridge Lane take a left, take a right at The Bear pub, walk down and then take a left for the Jubilee Hall then take a right into Mannyngham Way with the ground is on the right which they share with the local cricket club.

Arrange a taxi for coming back

Overton United

Ground - Overton Recreation Centre, Bridge Street Overton RG25 3HE **Telephone**: 07773 390735 **Home:** Blue & White Shirts, White Shorts, Blue Socks **Away:** All Green



Driving to the Ground



From the A34 take the B3400 to Overton, turn left at the traffic lights into Kingsclere Road, left at St Mary's church and the ground is opposite.



From the North train to **Basingstoke Railway Station** then walk and go over to Stance X of and take the **Stagecoach South 76 bus** going to Winchester and get off at the Library and

from there walk along High Street then take the first right into Bridge Street and cross the river Tess and the ground is 50 yards on the left just walk up the lane to the ground which will be in front of you.

From the South take the train to **Overton Railway Station** and walk out on to Hilltop Avenue and turn right and walk to the end and then turn left into Kingsclere Road and walk down to St Mary's Church and the ground is opposite.

Queen's Keep Southampton

Ground - Lordshill Recreation Centre Redbridge Lane Lordshill Southampton SO16 0XN Telephone: 07801 550337 Home: Yellow Shirts, Black Shorts, Yellow & Black Socks Away: White Shirts, Black Shorts, Red Socks



Driving to the Ground



Leave M27 at Junction 3 four Horses' Roundabout from the west take the third exit and from the east take the first exit leave, join the M271 and leave at Junction 1. At the roundabout take the first exit Bromhill Way, then at the next roundabout take the second exit towards Ardanac Park into Redbridge Way, at the Walnut pub take a right Redbridge Lane with the ground situated on the righthand side just after the 30mph sign and Cedar School.

Public Transport



Train to **Southampton Central Rail** and then walk out on and turn right into Wydam Place and from Stop SB take the **Bluestar 7 bus** at the Saint Pub on Windermere Avenue beside Millbrook FC ground, then first left into Godwin Avenue then at the top turn left into Colne Avenue and at the lights walk straight on into Frogmere Road, take the first right into Redbridge Lane at the David Lloyd Centre then follow the road right and the ground is on the right.

Stockbridge

Ground – Recreation Ground High Street Stockbridge SO20 6EU Telephone: 07799 289756 Home: All Red with White Trim Away: Yellow Shirts, Blue Shorts, Yellow Socks



Driving to the Ground



Take the A30 to Stockbridge with the ground which is located on the left just before A30/ A305 roundabout, from the A305 its first exit then first left and from High Street its left just before the roundabout up the driveway to the ground.

Public Transport



From the North take the train to **Andover Railway Station** then to the top the of the Station Approach and then take a right into the Avenue, at the T junction cross the road turn right and walk down to Rockwood School and take the **Stagecoach South 15 bus** opposite New Street on the High Street Stockbridge walk a few yards then turn left and walk up the lane to the ground.



From the South take the train to **Winchester Railway Station** then walk up Station Road and take a slight right into City Road and across from the Funeral Directors at stop SB take the **Stagecoach South 16 bus** to New Street and cross the road and walk to the ground on the left.



Ground: Hampshire FA, Winklebury Way, Basingstoke, RG23 8BF **Telephone**: 07725 675287 **Home:** Purple & White Shirts, Purple Shorts and Socks **Away:** Red & Yellow Shirts, Red Shorts and Socks



Driving to the Ground



Leave the M3 at Junction 6 from the south take the first exit and third exit from the north, then join the A339, take the exit for Aldermaston A340, at the roundabout take the second exit onto Aldermaston road South, at the Houndmills roundabout take the third exit onto Houndmills Road, then take the first exit at roundabout onto Ashwood Way with the ground is 500m on left side with its own car park.



Train to **Basingstoke Railway Station** and then walk over to Stop Y and take the **Stagecoach South 6 bus** to Hampton Court on Winklebury Way and the ground is two minutes on the left.

Upham

Ground: Upham Recreation Ground, Rays Farm, Upham, Southampton, SO32 1JJ **Telephone**: 07925 054873 **Home:** Red & Black Shirts, Black Shorts, Red Socks **Away:** Light Blue & Navy Shirts, Navy Shorts, Light Blue Socks



Driving to the Ground



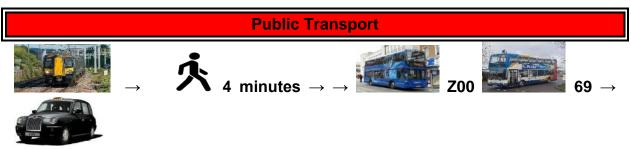
From North/West

From M3 Junction 9, then take the first exit onto the A272 (spitfire Link), straight on at the next roundabout, then at the next roundabout take the first exit onto the A31, then take a left for

Morestead, then take a left for Morestead and Winchester (Recreation Ground signpost) so turn right into Shoe Lane then with the pitch entrance at a sharp left turn at the top of the lane

From South.

From M27 Junction 10 and take A32 for Alton, straight on at the next roundabout, at the next roundabout take the first exit A334 for Fareham, then take the third exit at the roundabout onto the B2177 Winchester Road junction at Lower Upham, turn right into Upham Street and right into Shoe Lane sharp left turn at the top of the lane for the ground.



Train to **Eastleigh Railway Station** then take the **Bluestar Z00 bus** to Victena Place and then cross the road and take the **Stagecoach South 69 bus** to Lower Upham at the Alma Inn and then take a **taxi** to the ground as the road is to dangerous to walk the 34 minutes to the ground.

Whitley Wanderers

Ground: Meadowside, Whiteley Way, Whiteley, Fareham, PO15 7LJ **Telephone**: 07858 080724 **Home:** White Shirts, Black Shorts and Socks **Away:** Orange Shirts, Black Shorts and Socks



Driving to the Ground



Leave M27 at Junction 9 from the west take the first exit and from the east take the third exit at the roundabout and go straight on at the next into Whiteley, at the second roundabout take the second exit to Meadowside with a small car park.



Tesco on Whitney Way then walk back and walk around Tesco through the Shopping Centre to Meadowside Leisure Centre.